

Geologists' Association - South Wales Group Cymdeithas Y Daearegwyr - Grŵp De Cymru

Registered Charity Number 1054303

50 YEAR ARCHIVES 1960-2010 - PHOTOGRAPHS (i) 1960-2000

This section includes photographs showing the activities of the Group from 1960 to 2010.


The photos have been selected from the collections of several members, given for various purposes such as posters or other publications, or given following several general requests to members 2010-2013. All are thanked for their donations.

Older original photos have been digitally scanned, from prints or slides; more recent photos were given in a digital format.

The aim has been to include one page of photos for each event involving the Group, but in practice, only a small proportion of events has been photographed.

Where they have been identified, the names of members and visitors are included on the photos.

The name(s) of the photographer(s) is(are) also given on each page; please contact the copyright holder for permission to use for further purposes. For those few photos for whom the owner/copyright holder is unknown, we apologise for any omissions in this respect, and will be pleased to make appropriate acknowledgements in the future.



Douglas A. Bassett (1927– 2009)

Founder Chairman 1960-62 Editor 1965-1974 Honorary Member 1986

The first lecture of the new society in the Old College, Newport Road Cardiff



10.30 Saturday 23.01.1960

'Prospecting for Minerals'

Prof. David Williams Imperial College London

23 January 1960, first SWGA lecture

Prospecting for MineralsProf David Williams



9 April 1960, first SWGA field visit

Trwyn y Witch, Southerndown Leader: Trevor M. Thomas Photo
© Alun Thomas
Identified by
Alun Thomas 2010

1960 Spring excursions



Picking people up in Neath and at Morriston Cross

Meeting the bus outside the Blind Institute in FitzAlan Place, Cardiff





Wallace Building, Swansea University

University College Cardiff Buildings
Old College, Newport Road Cardiff,
geology used the bottom left part of the
building (old medical school)
Stopped using this venue early 1960s

University College Cardiff Buildings Dept of Engineering (Dept of Geology), Newport Road Cardiff,

Over the years, lectures in the winter took place in Swansea in the Wallace Building, and in Cardiff at various venues (Old College, Geology in the Dept of Engineering building, National Museum of Wales)

SWGA lectures





Provided by John H Davies Jan 2014



September 23-24 1961

Field Meeting, Saturday-Sunday Weekend Meeting to

The St Davids District

photo at **Newgale**

Leaders:

T.R.Owen (University College of Swansea), and

D.B. Norris (Dynevor Grammar School, Swansea).




2-3 October 1965, Field Meeting, Saturday-Sunday Weekend Meeting, overnight stay at Cardigan town.

19 Nov 2011

Rest identified by Alun Thomas 2010

North Pembrokeshire and South Cardiganshire photo at Aberaeron Leaders: Drs Gilbert Kelling and Wallace Bloxam (University College of Swansea).



18-20 October 1974, Field Meeting (at St. David's), Friday-Sunday Weekend Meeting

Structural and Sedimentological Techniques in Field Geology, Pembs; photo at Porthclais (Caerbwdy Sandstone)

Leaders: Drs Paul L. Hancock and Brian P.J. Williams (both University of Bristol)

Identified by Brian Williams 19 Nov 2011



Thought to be 5 July 1980, Field Meeting, Saturday

Geology of the Swansea and Neath valleys

Leader: Professor T. Richard Owen (University College of Swansea).

Photo © Alun Thomas LPG comment – there were many schoolchildren on this visit



18-20 May 1984, Field Meeting, Weekend Meeting

North Pembrokeshire; photo off St David's on way to **Ramsey Island**Leaders: Drs **Richard E. Bevins** and **Robert M. Owens** (both National Museum of Wales)

Photo © Alun Thomas Identified by Alun Thomas Jan 2010



1984/5, Field Meeting, may have been a National Museum Discovering Wales walk **Flat Holm**



Upper Palaeozoic and Mesozoic Structure and Sedimentology of the Clevedon and Portishead Coast
Leaders: Drs Brian P.J. Williams and Paul L. Hancock (both University of Bristol)


Photo © Alun Thomas Identified by Brian Williams 19 Nov 2011



The peat bed and the mud, west of Newport

14 October 1989, Field Meeting, Saturday
The Post-Glacial Geology of the
Severn Estuary
Leader: Prof John R. L. Allen
(University of Reading)





25 November 1989, Field Meeting, Saturday

Upper Palaeozoic Sedimentation on the North Crop of the South Wales Coalfield (Penwyllt quarry)

Leaders: Dr Tony Ramsay (Univ of Wales College Cardiff) and Dr H. Geraint Owen (Univ College of Swansea)



Photo ©Alun Thomas


'Charles Darwin', Barry Dock


3 November 1990, Field Meeting, Saturday **Geology of Barry and Barry Island** and

Visit to R.R.S. 'Charles Darwin' in Barry Dock

Leader: Alun J. Thomas

(late National Museum of Wales Schools Service)





14 April 1991, Field Meeting, Sunday, Joint Meeting with Open University Geological Society **Upper Carboniferous Geology of Carmarthen Bay,** photos at **Marros Sands** Leader: **Dr H. Geraint Owen** (University College of Swansea)





Photos © Lynda Garfield

1 June 1991, Field Meeting, Saturday **The Stones of Cardiff,** followed by a walk around **Cathays Cemetery**Leader: **Dr J. Eric Robinson** (University College of London)








30 November 1991, Field Meeting, Saturday

Old Red Sandstone of the Talgarth Area, photo at Pwll y Wrach

Leader: **Duncan Hawley** (Brecon Naturalists' Trust)

Photos © Alun Thomas



Lias on Carboniferous Limestone

7 March 1992, Field Meeting, Saturday **Jurassic of the Western Vale of Glamorgan Ogmore to Southerndown**

Leader: Dr John Cope (University of Wales College of Cardiff)



Photos © Lynda Garfield







22 May 1994, Field Meeting, Sunday

Ramsey Island Excursion

Leader: **Sid Howells** (Countryside Council for Wales)





Severn foreshore at Westbury on Trym

12 November 1995, Field Meeting, Sunday

Fossil Plants of the Forest of Dean

Leader: **J Hilton** (University of Wales Cardiff)



Friar's Point

Unconformity between the Carboniferous Limestone and Trias

23 March 1996, Afternoon Field Meeting, Saturday (set96)

Barry Island - Barry's Great Little Breaks

Leader: Alun J Thomas



November 1996



26 April 1998, Afternoon Field Meeting, Saturday

Coast between Pendine and Amroth

Leader: Dr Geraint Owen (University of Wales Swansea)

Photos
© Lynda Garfield



Geologists' Association – South Wales Group Russell Society Wales and West branch Geological Society South Wales group RIGS British Geological Survey Feature on David Davies

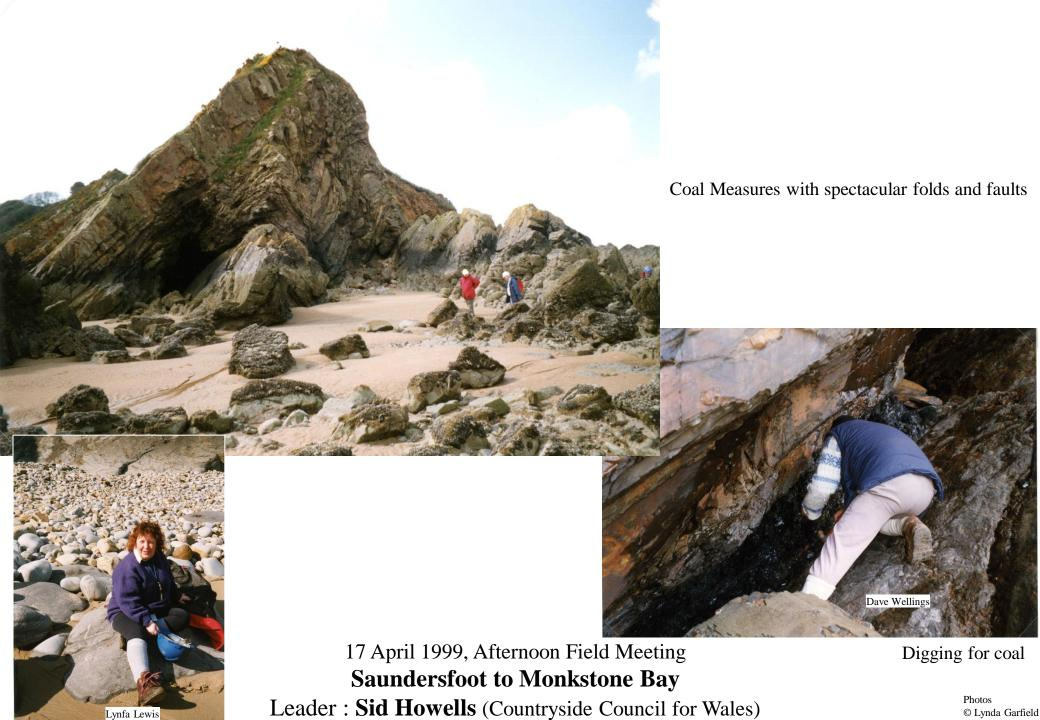
Daeareg yng Nghymru



Gareth Davies 1934-2009 President 1998-2000


Photos Lynda Garfield August 1998, Daeareg yng Nghymru: stand at the Eisteddfod Genedlaethol, Pencoed

Photos
© Dave Wellings





26-30 May 2000, GA event **Earth Alert**, Brighton



Just west of the Travellers Rest, top of Thornhill Hill.

22 June 2000, Cardiff conservation day

Walk around the Wenallt, searching for Rhiwbina Ironstone

Leader: Steve Howe (National Museum of Wales)



"Just a minute, I can find the grid reference to the nearest inch, but I still don't know where we are....."

Fun with GPS and grid refs

15 July 2000, Cardiff conservation day

Woods below Pentyrch

Leader: **Steve Howe** (National Museum of Wales)



Lynfa Lewis

Mayor of Bridgend, June 23 2002

Nigel McGaw Mike Lees Lynfa Lewis

2004

The Group mounted a display at **Kenfig** in 2001, 2002, 2003, 2004, 2005

30 July 2000, SWGA display



The Russell Society and SWGA stand,

environment pavilion




Writing the final report on the Eisteddfod, The Russell Society and SWGA



The SWGA stand

Photos

© Lynda Garfield © Dave Wellings



After searching all day with little success for elusive outcrops, we found these. Alas, they were not in Cardiff, but Caerphilly.

October 2000, Cardiff conservation day, Saturday

Blaen-nofydd quarry

Leader: **Steve Howe** (National Museum of Wales)